

Blue Ridge Land & Auction Co., Inc

Online Auction Bidders Agreement

Buyer agrees to immediately enter into the Real Estate Auction Purchase Contract approved by Seller, if declared the high bidder (winning bidder) by the auctioneer during the following auction:

AUCTION FOR – Sean Nester and Terry Nester (Life Estate)

AUCTION LOCATION - Online at www.BlueRidgeLandandAuction.HiBid.com

AUCTION DATE - Friday, September 20th, 2024 at 3 PM

*** Bids at 3 PM extend auction 2 minutes, and each bid during extension(s) restart 2-minute extension

See Paragraph 16 that addresses the "SOFT CLOSE".

<u>AUCTIONEER</u> – Matt Gallimore (Broker/Auctioneer) of Blue Ridge Land & Auction Company located at 102 South Locust Street, Floyd VA 24091 (540-745-2005) has contracted with "Seller" to offer to sell at public auction certain real property.

OFFERING -

Legally described as:

Tax ID: 07315; Parcel ID 87-A-25; WB 120, PG 670; Deed 63, Page 427; Consisting of +/-44.979 acres and improvements Address: TBD Horse Shoe Bend Rd., Hillsville, VA 24343

- Online Bidding Open NOW
- Online Bidding <u>Closes</u> on Friday, September 20th, 2024 at 3 PM (EST)

Bidder agrees that they have read and fully understand the Online Auction Bidders Agreement and the Terms and Conditions of this auction.

It is solely bidders' responsibility to contact the auction company at (540) 745-2005 with any questions regarding the auction, purchase agreement, or terms & conditions, prior to placing any bids in said auction.

Online Auction Terms & Conditions

- 1) **Seller Confirmation Auction:** The property is being offered in an Online Only Auction, with all bids being subject to the Seller's approval.
- 2) Bidding Registration: Online bidder hereby agrees that they must be properly registered for the online auction. If you need assistance with registration, contact Kaitlyn Harman at (540) 745-2005 or by email at <u>BlueRidgeLandandAuction@gmail.com</u>. Seller(s) may at their sole discretion request additional registration requirements from any bidder unknown to them or the auction company.
- 3) **Bidding Opens/Closes:** The Online Only Auction bidding shall be opened and begin closing on the dates and times stated above, subject to the soft close feature as outlined below in (#16).
- 4) Property Preview Dates: It is highly recommended that all bidders personally inspect the property prior to placing any bids in the auction. Property inspections are the sole responsibility of the bidders. The property may also be inspected by scheduling an appointment with the Auction Company at (540) 745-2005 or Auctioneer Matt Gallimore at (540) 239-2585.
- 5) No Financing Contingency: By participating in this auction, bidders hereby agree that their bid shall <u>NOT</u> be subject to the bidder's ability to obtain financing. Financing is NOT a contingency in the purchase agreement. However, if a bidder decides to purchase property with a loan, they should make sure they are approved for a loan and that lender is capable of completing on or before closing date.
- 6) Buyer's Premium: A Ten Percent (10%) Buyer's Premium shall be added to the final bid price place online, which will determine the Total Contract Sales Price. Bidders hereby understand that the Buyer's Premium shall be added to the winning bid to create the Total Contract Sales Price for which they are obligated to pay for the property. Example: (winning online bid \$100,000 + 10% buyer's premium = total purchase price of \$110,000).
- 7) Purchase Contract: Winning bidder hereby agrees to enter into the Real Estate Auction Purchase Contract which has been approved by the Seller, immediately upon being declared the Successful Bidder by the Auctioneer. Upon the close of the auction the winning bidder will be forwarded via email an Auction Real Estate Sales Contract to purchase the property. A signed copy of the Auction Real Estate Sales Contract must be received by United Country | Blue Ridge Land and Auction no later than 24 hours from the time said Purchase Contract was sent to the winning bidder. The Auction Real Estate Sales Contract may be e-signed, hand delivered, faxed, or scanned and emailed. A sample purchase contract is available for review online prior to placing any bids in the auction.

- 8) Earnest Money Deposit: A <u>\$10,000</u> non-refundable deposit will be wire transferred or hand delivered in the form of certified funds to United Country | Blue Ridge Land and Auction no later than 48 hours following the close of auction. See closing agents contact information below. The balance of the purchase price will be due in full at closing.
- 9) **Closing:** Closing shall be on or before **Monday, November 4th, 2024**. Buyers will be afforded the opportunity to close via email, mail, and wire transfer of certified funds.
- 10) Easements: The sale of the property is subject to any and all easements of record.
- 11) **Survey:** No survey is required to transfer title to the property and the Seller shall not provide any additional survey. If the Buyer desires a survey, it shall be at the Buyer's sole expense and shall not be a contingency or requirement in the purchase contract.
- 12) **Possession:** Possession of the property will be given upon payment in full of the purchase price and transfer of title, at closing.
- 13) **Deed:** Seller shall execute a general warranty deed conveying the property to the buyer(s).
- 14) **Taxes:** Seller shall pay any previous year's taxes (if due), and the current year's real estate taxes shall be prorated to the date of closing.
- 15) Online Auction Technology (Disclaimer): Under no circumstances shall Bidder have any kind of claim against United Country Blue Ridge Land and Auction, Broker of record, or anyone else, if the Internet service fails to work correctly before or during the auction. Online bidding is subject to technology faults and issues which are outside the control of the auction company. Bidder(s) are encouraged to use the "Maximum Bid" feature on the bidding platform and lock in their maximum bid amount if they are concerned about technology failure during the auction. The SELLER and/or Auction Company reserves the right to (pause) the online auction bidding in the event of any internal or external technology failure, to preserve the integrity of the auction event and maintain a fair and impartial bidding environment.
- 16) **Soft Close:** If a bid is received within the last 2 minutes of the auction, the auction close time will automatically extend 2 minutes to allow other bidders an opportunity to competitively bid prior to the auction closing. This feature eliminates "snipers" and encourages fair and impartial bidding from all participants.
- 17) **Disclaimer:** All information provided is believed to be accurate; however, no liability for its accuracy, errors or omissions is assumed. All lines drawn on maps, photographs, etc. are approximate. Buyers should verify the information to their satisfaction. Information is subject to change without notice. There are no warranties either expressed or implied pertaining to this property. Real estate is being sold "As-Is, Where-Is" with NO warranties expressed or implied. Please make all inspections and have financing arranged prior to the end of bidding. The Auctioneer reserves the right to bid on behalf of the Seller up to, but

not beyond the Seller's reserve price (if applicable). The property is available for and subject to sale prior to auction. By participating in this auction, Buyers hereby acknowledge that any bid(s) placed by them is a binding agreement to purchase the property, subject to the bid being approved by Seller (if applicable).

- 18) Broker Referral Fee: A Broker Referral Fee of 2% (of the High Bid Price) is offered to VA State Licensed Real Estate Brokers or Salesperson under the following conditions: Referring Agent must contact the Auction company and submit a Broker Participation Form signed by the buyer at least 48 hours prior to auction date. Form must be submitted via email to <u>BlueRidgeLandandAuction@gmail.com</u>. If these steps have not been completed, a broker referral fee will not be paid.
- 19) Pre-Auction Sales: As an agent for the Seller, the Auctioneer must present any and all bona fide written offers to the Seller, which may be created outside of the online bidding platform. Therefore, all properties are subject to pre-auction sales. Pre-auction offers must meet all off the auction terms and conditions and must be submitted to the Auctioneer on the Auction Real Estate Sales Contract, along with the required earnest deposit. Properly submitted offers will be presented to the Seller in a timely manner. Seller may accept or reject such offer at their sole and absolute discretion. When a pre-auction offer is submitted, all properly registered online bidders will be notified that "an offer" has been submitted and on which specific property, however the amount of the offer shall remain confidential. All pre-auction offers must allow a minimum of 24 hours for seller's acceptance. A Broker Referral Fee of 2% (of High Bid Price) is offered to a cooperating VA State Licensed Real Estate Broker or Salesperson on any pre-auction offers that are properly completed and submitted on the appropriate forms provided by the auction company.
- 20) Life Estate: Life Estate for Terry Nester will be terminated at closing.

Matt Gallimore – United Country Blue Ridge Land and Auction Owner, Real Estate Broker, Auctioneer, MBA 102 South Locust Street; PO Box 234 Floyd, VA 24091 540-239-2585 <u>Gallimore.Matt@gmail.com</u>

Individual State License #'s

| Virginia Auctioneer License # | 2907004059 |
|---|------------|
| Virginia Real Estate Broker License # | 0225062681 |
| North Carolina Auctioneer License # | 10250 |
| North Carolina Real Estate Broker License # | 311692 |
| Tennessee Auctioneer License # | 7095 |
| Tennessee Real Estate Broker License # | 350819 |
| South Carolina Auctioneer License # | 4757 |
| | |

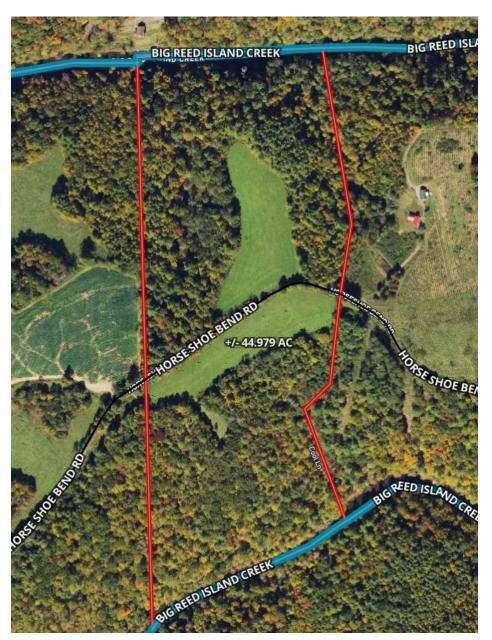
Firm State License #'s

| Virginia Auction Firm License # | 2906000294 |
|---|------------|
| Virginia Real Estate Firm License # | 0226000240 |
| North Carolina Auction Firm License # | 10299 |
| North Carolina Real Estate Firm License # | C35716 |
| Tennessee Real Estate Firm License # | 263941 |
| South Carolina Auction Firm License # | 4208 |



Aerial

Auction Services

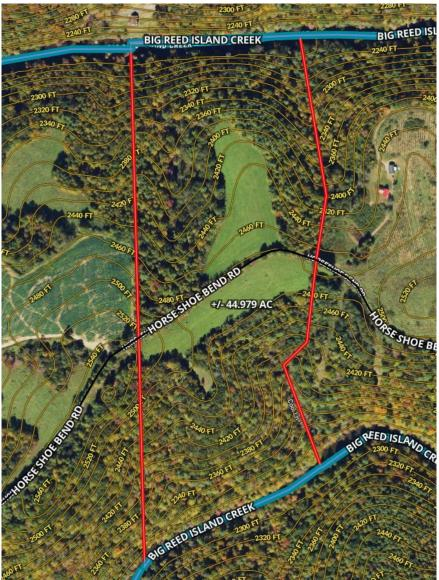


 ** Aerial and contour map show approximate boundaries. Use for illustration purposes only. Refer to survey for exact boundaries. **



Contour

Auction Services



** Aerial and contour map show approximate
 boundaries. Use for illustration purposes only. Refer
 to survey for exact boundaries. **



Country Real Estate Trail Map

Auction Services





Neighborhood

Horse Shoe Bend Rd., Hillsville, VA 24343



Auction Services



Location

Auction Services

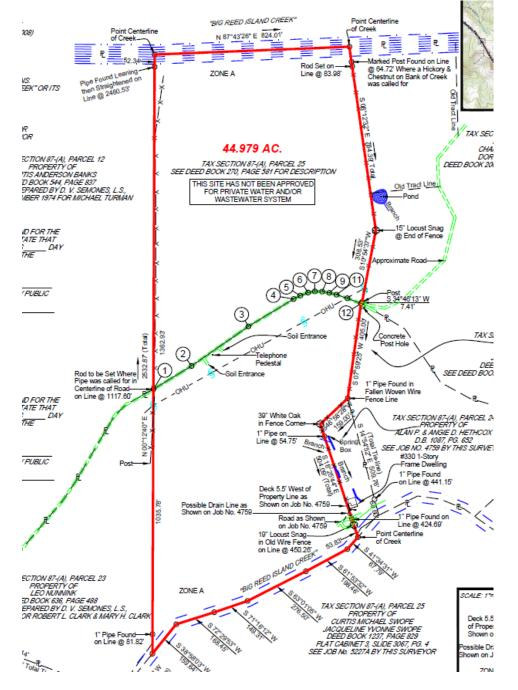
TBD Horse Shoe Bend Rd., Hillsville, VA 24343







Auction Services



| of 1 | | 0 ¢ | - | | | | | | | | | | Value | 75000 | | | | |
|---------------------|---|--|---|--|---|--|--|--|--|---|--|--|--|---|---|--------|--|--|
| 6/2024 Card No. 1 | | | | | | 01/01/2021 | 2021 | 144000 0 | 144000 | | | | nfluence Factor | | | | | |
| Printed 03/0 | | CSBY CARL r: WB 120, 670 | r: 063, 0427 | | | 01/01/2017 | 2017 | 144000 0 | 144000 | | ß | | | 75000 69000 | | | | |
| | OF OWNERSHIP | NEST | | | RECORD | 01/01/2013 | 2013 | 121000 0 | 121000 | | CALCULATION | | | 3000.00 | | | | |
| | TRANSFER Date | 01/24/20 | | | VALUATION | | Reassessment | 119000 0 | 119000 | | ND DATA AND | | Base Rate | 0 3000.00 3000.00 | | | | |
| Tax ID 073 | | | | URAJ | | 01/01/2004 | Reassessment | 82 600 0 | 82600 | | ГЪ | | | 1.0 | | | | |
| | ESTER | | | | | 01/01/1998 | | 33500 22700 | 56200 | | | asured Table | | 25.0000 23.0000 | | | | |
| NERSHIP | TERRY MICHAEL NE. PERRY MICHAEL NE. | JEORD, VA 24141 907 | | AGRI | | essment Year | son for Change | | H | | | | | 100 | | | | |
| MO | | RAD | | | | Ass | Rea | VAL | | | | | Land Type | pen Land d | | | | |
| INFORMATION | | ч | aast | al/Undev (20-99 JRMATION | | | | | | | | | | 1 3 Rural OF 2 6 Woodland | | | | |
| MINISTRATIVE | A 25 | t Farcel Numbei rty Address | E SHUE BEND KD borhood County Southe | rty Class 5-Agricultura G DISTRICT INFC | | | | | Site Description | graphy: | Public Utilities: | et or Road: | red horhood: -c | ig: - Acres: 000 | | | | |
| | ATIVE INFORMATION OWNERSHIP Tax ID 07315 Tax ID 07315 Printed 03/06/2024 card No. 1 of $\frac{1}{10000000000000000000000000000000000$ | ATIVE INFORMATION OWNERSHIP Tax ID 07315 Tax ID 07315 Printed 03/06/2024 Card No. 1 of NESTER GROSBY CARL ESTATE TAXINSFER OF OWNERSHIP CO TERRY MICHAEL NESTER 1300 PRESTON ST Date Date | <pre>I INFORMATION OWNERSHIP OWNERSHIP Tax ID 07315 Tax ID 07315 Printed 03/06/2024 Card No. 1 of 1 NESTER GROSBY CARL ESTATE C TERRY MICHAEL NESTER C TERRY MICHAEL NESTER C TERRY MICHAEL NESTER C TERRY MICHAEL NESTER D of 01/24/2022 NESTER GROSBY CARL R D 907 03/24/1999 03/24/1999 03/24/1999</pre> | FORMATION OWNERSHIP OWNERSHIP Tax ID 07315 Tax ID 03/06/2024 card No. 1 of 1 No. Tax ID 07 Testry michael nester 1300 frequencies for the tax ID 07 | ATIONOWNERSHIPTaxID 07315TaxID 07315Printed 03/06/2024 card No. 1of 1NESTER GROSBY CARL ESTATE CO TERRY MICIAL INESTERNESTER GROSBY CARL ESTATE TADFORD, VA 24141Printed 03/06/2024 card No. 1of 1NEDFORD, VA 24141 R 907DateDateDateND 90701/24/2022NESTER GROSBY CARL Bk/Pg: WB 120, 67001/24/2029(20-99Ac)DATEDateDate(20-99Ac)DATEDateDate(20-99Ac)DATEDateDate(20-99Ac)DATEDateDate(20-99Ac)DATEDateDate(20-99Ac)DATEDateDate(20-99Ac)DATEDateDate(20-99Ac)DATEDateDate(20-99Ac)DATEDateDate(20-99Ac)DATEDateDate(20-99Ac)DATEDateDate(20-99Ac)DATEDATEDATE(20-99Ac)DATEDATEDATE(20-99Ac)DATEDATEDATE(20-99Ac)DATEDATEDATE(20-99Ac)DATEDATEDATE(20-99Ac)DATEDATEDATE(20-99Ac)DATEDATEDATE(20-99Ac)DATEDATEDATE(20-99Ac)DATEDATEDATE(20-99Ac)DATEDATEDATE(20-99Ac)DATEDATEDATE(20-99Ac)DATEDATEDATE(20-99 | ATION OWNERSHIP Tax ID 07315 Tax ID 07315 Printed 03/06/2024 Card No. 1 of NESTER GROSEY CARL ESTATE OC TERY MICHAEL NESTER 1300 FRESTON ST TAADSTER OF OWNERSHIP Printed 03/06/2024 Card No. 1 of NEADFORD, VA 24141 Date Date Date RD 907 D1/24/2022 NESTER GROSEY CARL BK/PG: WE 120, 670 01/24/1999 (20-99Ac) AGRICULTURAL DATE DATE 063, 0427 | Definition OWNERSHIP Tax ID 07315 Tax ID 07315 Printed 03/06/2024 card No. 1 of NESTER GROEDY CARL ESTATE CO TERN UNCHARL NESTER 1000 FRESTON ST ADFORD, VA 24141 Date Printed 03/06/2024 card No. 1 of Name of the stand s | Definition Definition Printed 03/06/2024 Card No. 1 of 1 INSTER GROSHY CARL ESTATE OUT ERRORDS VARIENTS ISOO FRESTON ST NAPPORD, VA 24141 Tax ID 07315 Transfers of ownership Transfers of ownership Date Printed 03/06/2024 Card No. 1 of 1 ISOO FRESTON ST NAPPORD, VA 24141 Date Date Date Printed 03/06/2024 Card No. 1 of 1 (1000 FRESTON ST NAPPORD, VA 24141 Date Date Date Date Date (2009Ac) RAPPORD, VA 24141 Date D1/24/2022 NESTER GROSHY CARL BK/PG: WB 120, 670 01/24/202 Date (2009Ac) AGRUCULTURAL D1/24/2022 NESTER GROSHY CARL BK/PG: 063, 0427 D427 (2009Ac) AGRUCULTURAL BK/PG: 063, 0427 D427 (2009Ac) ASSecond To 1/01/098 01/01/2008 01/01/2017 01/01/2021 (2009Ac) Assessment Reassessment Reassessment 2017 01/01/2021 | INTERMATION OWNERSHIP TO PROPOSITION Tax ID 07315 Partnet 03/06/2024 Card No. 1 of 1 r Date Date Partnet 03/06/2024 Card No. 1 of 1 r Date Date Date Date r Date Date Date Date r Date 01/24/2022 NESTER GODSP CARL 01/24/2026 r Date 01/24/2022 NESTER GODSP CARL 01/24/2026 r Date 01/24/2022 NESTER GODSP CARL 01/24/2026 al/Under 10-999 BK/Pg: 063, 0427 Date al/Under 10-24/2022 NESTER GODSP CARL 01/24/2026 Al/Date Date DATE DATE DATE Alloner 10-001/2019 01/01/2004 01/01/2013 01/01/2017 Assessment Year 01/01/1998 01/01/2006 01/01/2016 01/01/2017 <td>DATION OWNERSHIP Tax ID 07315 Tax ID 07315 Tax ID 07315 Tax ID 07315 Tax ID 0706/2024 Card No. 1 of COTERN MICHAEL NESTER COTERN MICHAEL NESTER Date Tax ID 076/2024 Card No. 1 of COTERN MICHAEL NESTER DADPORD, VA 24141 Date Date Date Date COTAGE NATION SET R DOT DATE DATE DATE DATE DATE DATE DATE (20-99Ac) RD DOT DOT DOT DATE DATE</td> <td>Date Description Tax ID 07315 Tax ID 07315 Faile Funded 03/06/2024 Faile Faile</td> <td>MATION DATION DATION TAX ID 07315 TAX ID 07315 Dirtied 03/06/2024 Card No. 1 of NEWRENTIN CONTREXT NACTARL BETTIN CONTREXT NACTARL BETTIN CONTREXT NACTARL STATE TAX ID 07315 TAN ID 03/06/2024 Card No. 1 of NAPPED, VA 24141 Date Date Date Dirted 03/06/2024 Card No. 1 of NAPPED, VA 24141 Date Date Date Dirted 03/06/2024 Card No. 1 of NAPPED, VALUT Date Dirted 03/06/2024 Card No. 1 Dirted 03/06/2024 C</td> <td>MATCON OWNERSEITS Tax ID 07315 Tax ID 07315 Tax ID 07315 Tax ID 07305 Card No. 1 of Topo Frest Wortsman MSTER OF OWNERSEIN MSTER OF OWNERSEIN MILED 03/06/2024 Card No. 1 of Topo Frest Wortsman MSTER OF OWNERSEIN MSTER OF OWNERSEIN MILED 03/06/2024 Card No. 1 of Topo Frest Wortsman MSTER FORD MSTER FORD<td>METON OWNERSITE TARKON F Tax ID 07315 Tax ID 07315 Finted 03/06/2024 Card No. 1 of 1 100 FREATOR INSTERS 100 FREATOR STATE 100 FREATOR INSTERS TAX ID 07315 TAX ID 07315 TAX ID 03/06/2024 Card No. 1 of 1 100 FREATOR INSTERS 100 FREATOR INSTERS TAX ID 073 TAX ID 07306 TAX ID 07306 TAX ID 07306 TAX ID 0741099 TAX ID 074109 TAX ID 074109 TAX ID 074109 TAX ID 074109 TAX ID 07411 TAX ID 074109 TAX ID 0741019 TAX ID 0</td><td>MEDIA DESCRIPTION REFERENCE STATE STATE STORT TANID 07315 TANID 07315 TANID 07315 DEFINITION TANES OF CONSERTING TANES OF CONSERTING TANES</td><td>Matrix</td><td>$\begin{array}{c ccccccccccccccccccccccccccccccccccc$</td><td></td></td> | DATION OWNERSHIP Tax ID 07315 Tax ID 07315 Tax ID 07315 Tax ID 07315 Tax ID 0706/2024 Card No. 1 of COTERN MICHAEL NESTER COTERN MICHAEL NESTER Date Tax ID 076/2024 Card No. 1 of COTERN MICHAEL NESTER DADPORD, VA 24141 Date Date Date Date COTAGE NATION SET R DOT DATE DATE DATE DATE DATE DATE DATE (20-99Ac) RD DOT DOT DOT DATE DATE | Date Description Tax ID 07315 Tax ID 07315 Faile Funded 03/06/2024 Faile Faile | MATION DATION DATION TAX ID 07315 TAX ID 07315 Dirtied 03/06/2024 Card No. 1 of NEWRENTIN CONTREXT NACTARL BETTIN CONTREXT NACTARL BETTIN CONTREXT NACTARL STATE TAX ID 07315 TAN ID 03/06/2024 Card No. 1 of NAPPED, VA 24141 Date Date Date Dirted 03/06/2024 Card No. 1 of NAPPED, VA 24141 Date Date Date Dirted 03/06/2024 Card No. 1 of NAPPED, VALUT Date Dirted 03/06/2024 Card No. 1 Dirted 03/06/2024 C | MATCON OWNERSEITS Tax ID 07315 Tax ID 07315 Tax ID 07315 Tax ID 07305 Card No. 1 of Topo Frest Wortsman MSTER OF OWNERSEIN MSTER OF OWNERSEIN MILED 03/06/2024 Card No. 1 of Topo Frest Wortsman MSTER OF OWNERSEIN MSTER OF OWNERSEIN MILED 03/06/2024 Card No. 1 of Topo Frest Wortsman MSTER FORD MSTER FORD <td>METON OWNERSITE TARKON F Tax ID 07315 Tax ID 07315 Finted 03/06/2024 Card No. 1 of 1 100 FREATOR INSTERS 100 FREATOR STATE 100 FREATOR INSTERS TAX ID 07315 TAX ID 07315 TAX ID 03/06/2024 Card No. 1 of 1 100 FREATOR INSTERS 100 FREATOR INSTERS TAX ID 073 TAX ID 07306 TAX ID 07306 TAX ID 07306 TAX ID 0741099 TAX ID 074109 TAX ID 074109 TAX ID 074109 TAX ID 074109 TAX ID 07411 TAX ID 074109 TAX ID 0741019 TAX ID 0</td> <td>MEDIA DESCRIPTION REFERENCE STATE STATE STORT TANID 07315 TANID 07315 TANID 07315 DEFINITION TANES OF CONSERTING TANES OF CONSERTING TANES</td> <td>Matrix</td> <td>$\begin{array}{c ccccccccccccccccccccccccccccccccccc$</td> <td></td> | METON OWNERSITE TARKON F Tax ID 07315 Tax ID 07315 Finted 03/06/2024 Card No. 1 of 1 100 FREATOR INSTERS 100 FREATOR STATE 100 FREATOR INSTERS TAX ID 07315 TAX ID 07315 TAX ID 03/06/2024 Card No. 1 of 1 100 FREATOR INSTERS 100 FREATOR INSTERS TAX ID 073 TAX ID 07306 TAX ID 07306 TAX ID 07306 TAX ID 0741099 TAX ID 074109 TAX ID 074109 TAX ID 074109 TAX ID 074109 TAX ID 07411 TAX ID 074109 TAX ID 0741019 TAX ID 0 | MEDIA DESCRIPTION REFERENCE STATE STATE STORT TANID 07315 TANID 07315 TANID 07315 DEFINITION TANES OF CONSERTING TANES | Matrix | $ \begin{array}{c ccccccccccccccccccccccccccccccccccc$ | |

S

COM1: 87 - (A) - 25 LAND: ON REED ISLAND CR TR22: TRANSFER 2022 Supplemental Cards TOTAL LAND VALUE

144000

144000

TRUE TAX VALUE

This deed made and entered into this 18th day of April, 1977, by and between Lenoria N. Goad, Widow, Herbert Goad and Mamie B. Goad, his wife, Ralph Goad and Hazel Goad, his wife, Bessie Mae Hardy and T. J. Hardy, Jr., her husband, parties of the first part, and Robert Lee Goad and Maude B. Goad, his wife, parties of the second part.

WITNESSETH, that for and in consideration of the sum of Nine Thousand and No/100 Dollars, (\$9,000.00), cash in hand paid, paid equally to Herbert Goad, Ralph Goad, and Bessie Mae Hardy, the receipt of which is hereby acknowledged, the said parties of the first part doth convey unto the said parties of the second part, equally and jointly, in fee simple, with covenants of General Warranty of Title, all of their undivided interest in a tract of land lying and being in Laurel Fork Magisterial District of Carroll County, Virginia, and bounded and further described as follows:

BEGINNING at a maple on the bank of said Reed Island; thence up the same and binding thereon East 53 poles to a hickory and chestnut on the bank of said Reed Island; thence leaving said Reed Island and running S. 10° E. 44 poles up a small branch and crossing same to a locust at the edge of an old field, S. 20° E. 50 poles crossing a ridge to two chestnut sprouts by a fence; thence a southwest course about 8 poles to a chestnut and white oak at the corner of a new fence, S. 7 E. with said fence on the west side thereof 27 poles to a locust on the bank of said Reed Island; thence up the same and binding thereon S. 57 W. 28 poles to a white oak and maple S. 60 W. 32 poles to a hickory and locust corner of Rebecca Combs Land and thence N. 158 poles to the begin-

300K 270 MEE 381.

ning, containing 48 acres, more or less, and being the same land conveyed to Wm. I Goad by John Dickerson and Nancy V. Dickerson, his wife, and recorded in the Clerk's Office of Carroll County, Virginia, in deed Book No. 33, Page No. 429.

By way of explanantion, Wm. I. Goad died February 11, 1968, intestate, seized of the above tract of land and left surviving his widow, Lenoria N. Goad, and the following children, Herbert Goad, Robert Goad, Ralph Goad, and Bessie Mae Hardy, who inherited the land, subject to the dower of Lenoria N. Goad, and said Lenoria N. Goad joins in this deed to relinquish her dower interest in said land.

It being understood by all the parties to the deed that the road leaving Highway 58 at Robert Goad store, formerly Dell Mc-Grady, is a public road to farm known as the Henry Nester old Home Place, a distance of approximately 1~1/2 miles.

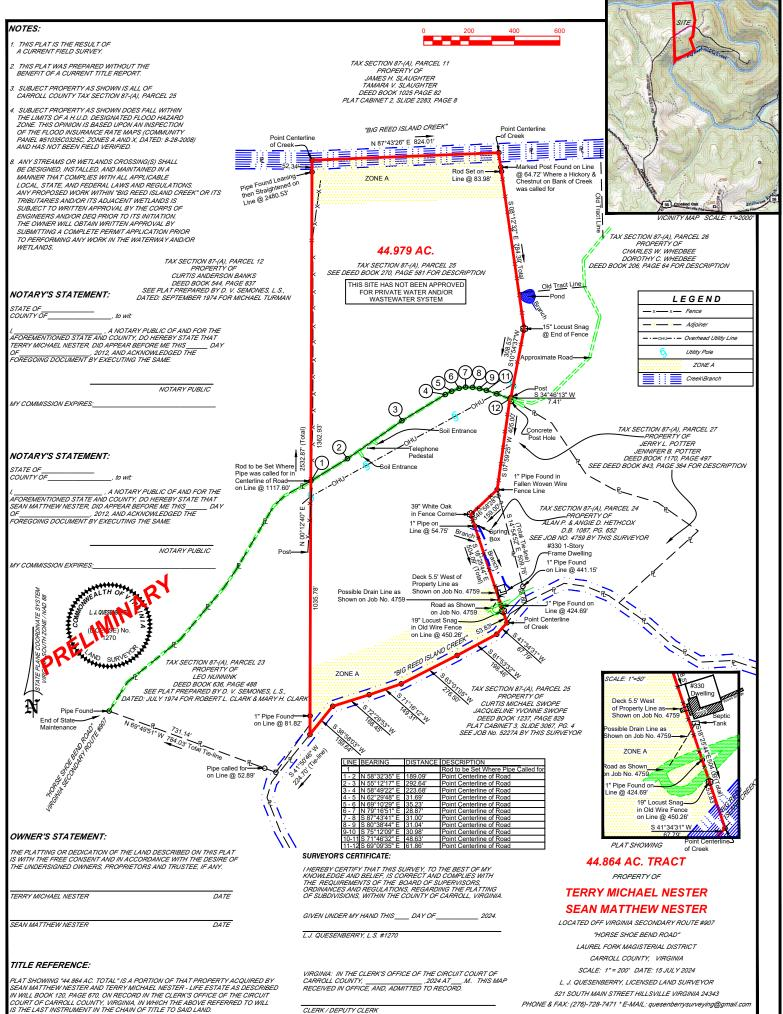
Said grantees to have and to hold said land with all legal appurtenances thereunto belonging.

The said parties of the first part covenant that they have the right to convey the said land to the grantees; that they have done no act to encumber the said land; that the said grantees shall have quiet possession of the land, free from all encumbrances, and that they, the said parties of the first part will execute such further assurance of the said land as may be requisite.

Witness the following signatures and seals. (SEAL) Lenoria N. Goad (SEAL)

BOOK 270 HULDSZ

1/1



JOB No. 5271

CLERK / DEPUTY CLERK

CONTRACT OF PURCHASE

THIS CONTRACT OF PURCHASE (hereinafter "Contract") is made as of <u>September 20th 2024</u>, between <u>Sean Nester and Terry Nester (Life Estate)</u> owner of record of the Property sold herein (hereinafter referred to as the "Seller"), and

(hereinafter referred to as the "Purchaser", whether one or more). The Purchaser was the successful bidder at a public auction of the Property held on this date and this Contract restates the terms of sale announced prior to the auction sale.

- 1. **Real Property.** Purchaser agrees to buy, and Seller agrees to sell the land and all improvements thereon and appurtenances thereto which fronts upon a public street or has a recorded access easement to a public street (hereinafter referred to as the "Property"), located in the County of Carroll, Virginia, and described as:
 - 1. PARCEL ID 87-A-25; Tax ID: 07315; WB 120, PG 670; Deed 63, Page 427; Consisting of +/- 44.979 acres and improvements

Address: TBD Horse Shoe Bend Rd., Hillsville, VA 24343

2. Purchase Price: The purchase price of the Property is equal to the auction bid price plus 10% Buyer's Premium, which is as follows:

(hereinafter referred to as the "Purchase Price"), which shall be paid to the Settlement Agent (designated below) at settlement ("Settlement") by certified or cashier's check, or wired funds, subject to the prorations described herein.

- **3. Deposit.** Purchaser has made a deposit with the Auction Company, of <u>\$10,000</u> (hereinafter referred to as the "Deposit"). The Deposit shall be held by the Auction Company, pursuant to the terms of this Contract, until Settlement and then applied to the Purchase Price.
- 4. Settlement Agent and Possession. Settlement shall be made at _

on or before <u>November 4th 2024</u> ("Settlement Date"). Time is of the essence. Possession shall be given at Settlement.

5. Required Disclosures.

(a) **Property Owners' Association Disclosure.** Seller represents that the Property <u>is</u> not located within a development that is subject to the Virginia Property Owners' Association Act ("Act") (Virginia Code § 55-508 through § 55-516). If the Property is within such a development, the Act requires Seller to obtain an association disclosure packet from the property owners' association and provide it to Purchaser.

The information contained in the association disclosure packet shall be current as of a specified date which shall be within 30 days of the date of acceptance of the Contract by the Seller. Purchaser may cancel this Contract: (i) within 3 days after the date of the Contract, if on or before the date that Purchaser signs the Contract, Purchaser receives the association disclosure packet or is notified that the association disclosure packet will not be available; (ii) within 3 days after hand-delivered receipt of the association disclosure packet or notice that the association disclosure packet will not be available; or (iii) within 6 days after the post-marked date, if the association disclosure packet or notice that the association disclosure packet will not be available is sent to Purchaser via the United States mail. Purchaser may also cancel the Contract, without penalty, at any time prior to Settlement if Purchaser has not been notified that the association disclosure packet will not be available and the association disclosure packet is not delivered to Purchaser. Purchaser's notice of cancellation shall be either hand-delivered or sent via United States mail, return receipt requested, to Seller. Purchaser's cancellation pursuant to this subsection shall be without penalty. This Contract shall become void upon cancellation and the Deposit shall be refunded in full to Purchaser upon Purchaser's notice of cancellation.

If more than 6 months have elapsed between the date of ratification of this Contract and the Settlement Date, Purchaser may submit a copy of the Contract to the property owners' association along with a request for assurance that the information required by Virginia Code § 55-512 previously furnished to Purchaser in the association disclosure packet remains materially unchanged; or, if there have been material changes, a statement specifying such changes. Purchaser shall be provided with such assurances or such statement within 10 days of the receipt of such request by the property owner's association. Purchaser may be required to pay a fee for the preparation and issuance of the requested assurances. Said fee shall reflect the actual costs incurred by the property owners' association in providing such assurances but shall not exceed \$100.00 or such higher amount as may now or hereafter be permitted pursuant to applicable statutes.

Any rights of Purchaser to cancel the Contract provided by the Act are waived conclusively if not exercised prior to Settlement.

(b) **Virginia Residential Property Disclosure Act**. The Virginia Residential Property Disclosure Act (§55-517 et seq. of the Code of Virginia) requires the owner of certain residential real property, whenever the property is to be sold or leased with an option to buy, to furnish to the purchaser a RESIDENTIAL PROPERTY DISCLOSURE STATEMENT stating the owner makes certain representations as to the real property. Said form is not attached because property is vacant land and exempt.

(c) **Virginia Condominium Act.** Pursuant to Virginia Code § 55-79.97, Seller represents that the Property is <u>not</u> a condominium unit. If the Property is a condominium unit, this Contract is subject to the Virginia Condominium Act that requires Seller to furnish Purchaser with certain financial and other disclosures prior to entering into a binding contract. If the required disclosures are unavailable on the date of ratification, Seller shall

Seller's Initials

promptly request them from the unit condominium owners' association and provide them to Purchaser who shall acknowledge receipt in writing upon delivery. If Purchaser fails to receive the disclosures within 15 days after the date of ratification of this Contract or the disclosures are found unacceptable to Purchaser, Purchaser may void this Contract by delivering notice to the Broker within 3 days after the disclosures are received or due (if not received) and Purchaser's Deposit shall be returned promptly.

If more than 60 days have lapsed between the date of ratification of this Contract and the Settlement Date, Purchaser may submit a copy of the Contract to the unit owners' condominium association with a request for assurance from the unit owners' condominium association that there have been no material changes from the previously furnished information from the unit owners' condominium association.

Purchaser may declare this Contract void within 3 days after either receipt of the required disclosures or of notice that there are material changes, or the failure of the condominium unit owners' association to provide assurances (within 10 days after receipt of Purchaser's request) that there have been no material changes.

(d) Mechanics' and Materialmen's Liens.

NOTICE

Virginia law (Virginia Code § 43-1 *et seq.*) permits persons who have performed labor or furnished materials for the construction, removal, repair or improvement of any building or structure to file a lien against the Property. This lien may be filed at any time after the work is commenced or the material is furnished, but not later than the earlier of (i) 90 days from the last day of the month in which the lienor last performed work or furnished materials or (ii) 90 days from the time the construction, removal, repair or improvement is terminated.

AN EFFECTIVE LIEN FOR WORK PERFORMED PRIOR TO THE SETTLEMENT DATE MAY BE FILED AFTER SETTLEMENT. LEGAL COUNSEL SHOULD BE CONSULTED.

(e) **Title Insurance Notification.** Purchaser may wish at Purchaser's expense to purchase owner's title insurance. Depending on the particular circumstances of the transaction, such insurance could include affirmative coverage against possible mechanics' and materialmen's liens for labor and materials performed prior to Settlement and which, though not recorded at the time of recordation of Purchaser's deed, could be subsequently recorded and would adversely affect Purchaser's title to the Property. The coverage afforded by such title insurance would be governed by the terms and conditions thereof, and the premium for obtaining such title insurance coverage will be determined by its coverage.

Seller's Initials

(f) **Choice of Settlement Agent.** Virginia's Consumer Real Estate Settlement Protection Act provides that the purchaser or borrower has the right to select the settlement agent to handle the closing of this transaction. The settlement agent's role in closing this transaction involves the coordination of numerous administrative and clerical functions relating to the collection of documents and the collection and disbursement of funds required to carry out the terms of the contract between the parties. If part of the purchase price is financed, the lender for the purchaser will instruct the settlement agent as to the signing and recording of loan documents and the disbursement of loan proceeds. No settlement agent can provide legal advice to any party to the transaction except a settlement agent who is engaged in the private practice of law in Virginia and who has been retained or engaged by a party to the transaction for the purpose of providing legal services to that party.

Variation by agreement: The provisions of the Consumer Real Estate Settlement Protection Act may not be varied by agreement, and rights conferred by this chapter may not be waived. The Seller may not require the use of a particular settlement agent as a condition of the sale of the property.

Escrow, closing and settlement service guidelines: The Virginia State Bar issues guidelines to help settlement agents avoid and prevent the unauthorized practice of law in connection with furnishing escrow, settlement or closing services. As a party to a real estate transaction, the purchaser or borrower is entitled to receive a copy of these guidelines from your settlement agent, upon request, in accordance with the provisions of the Consumer Real Estate Settlement Protection Act.

6. Standard Provisions.

(a) **Deposit.** If Purchaser fails to complete settlement on or before the Settlement Date, time being of the essence, the Deposit shall be forfeited to the Seller. Such forfeiture shall not limit any liability of the defaulting Purchaser or any rights or remedies of the Seller with respect to any such default, and the defaulting Purchaser shall be liable for all costs of re-sale of the Property (including attorney's fees of Seller), plus any amount by which the ultimate sale price for the Property is less than the defaulting purchaser's bid. After any such default and forfeiture, the Property may, at the discretion of the Seller, be conveyed to the next highest bidder of the Property whose bid was acceptable to the Seller. In the event the Seller does not execute a deed of conveyance for any reason, the Purchaser's sole remedy shall be the refund of the deposit. Immediately upon delivery of the deed for the Property by the Seller, all duties, liabilities, and obligations of the Seller, if any, to the purchaser with respect to the Property shall be extinguished.

(b) **Expenses and Prorations.** Seller agrees to pay the costs of preparing the deed, certificates for non-foreign status and state residency and the applicable IRS Form 1099, and the recordation tax applicable to grantors. Except as otherwise agreed herein, all other expenses incurred by Purchaser in connection with the Contract and the transaction set forth therein, including, without limitation, title examination costs, insurance premiums,

Seller's Initials

survey costs, recording costs, loan document preparation costs and fees of Purchaser's attorney, shall be borne by Purchaser. All taxes, assessments, interest, rent and mortgage insurance, if any, shall be prorated as of Settlement. In addition to the Purchase Price, Purchaser shall pay Seller (i) for all propane remaining on the Property (if any) at the prevailing market price as of Settlement and (ii) any escrow Deposits made by Seller which are credited to Purchaser by the holders thereof.

(c) **Title.** At Settlement, Seller shall convey to Purchaser good and marketable fee simple title to the Property by **Deed of General Warranty**, free of all liens, tenancies, defects and encumbrances, except as otherwise indicated herein, and subject only to such restrictions and easements as shall then be of record which do not affect the use of the Property for residential purposes or render the title unmarketable. If a defect is found which can be remedied by legal action within a reasonable time, Seller shall, at Seller's expense, promptly take such action as is necessary to cure the defect. If Seller, acting in good faith, is unable to have such defect corrected within 60 days after notice of such defect is given to Seller, then this Contract may be terminated by either Seller or Purchaser. Purchaser may extend the date for Settlement to the extent necessary for Seller to comply with this Paragraph but not longer than 60 days.

(d) **Land Use Assessment.** In the event the Property is taxed under land use assessment and this sale results in disqualification from land use eligibility, Seller shall pay, when assessed, whether at or after Settlement, any rollback taxes assessed. If the Property continues to be eligible for land use assessment, Purchaser agrees to make application, at Purchaser's expense, for continuation under land use, and to pay any rollback taxes resulting from failure to file or to qualify.

(e) **Risk of Loss.** All risk of loss or damage to the Property by fire, windstorm, casualty or other cause, or taking by eminent domain, is assumed by Seller until Settlement. In the event of substantial loss or damage to the Property before Settlement, Purchaser shall have the option of either (i) terminating this Contract, or (ii) affirming this Contract, with appropriate arrangements being made by Seller to repair the damage, in a manner acceptable to Purchaser, or Seller shall assign to Purchaser all of Seller's rights under any applicable policy or policies of insurance and any condemnation awards and shall pay over to Purchaser any sums received as a result of such loss or damage.

(f) **Property Sold "As Is".** Purchaser agrees to accept the Property at Settlement in its present physical condition. No representations or warranties are made as to zoning, structural integrity, physical condition, environmental condition, construction, workmanship, materials, habitability, fitness for a particular purpose, or merchantability of all or any part of the Property.

(g) **Counterparts.** This Contract may be executed in one or more counterparts, with each such counterpart to be deemed an original. All such counterparts shall constitute a single agreement binding on all the parties hereto as if all had signed a single document. It is not necessary that all parties sign all or any one of the counterparts, but each party must sign at least one counterpart for this Contract to be effective.

(h) Assignability. This Contract may not be assigned by either Seller or Purchaser without the written consent of the other.

(i) **Miscellaneous.** The parties to this Contract agree that it shall be binding upon them, and their respective personal representatives, successors and assigns, and that its provisions shall not survive Settlement and shall be merged into the deed delivered at Settlement except for the provisions relating to rollback taxes. This Contract contains the final agreement between the parties hereto, and they shall not be bound by any terms, conditions, oral statements, warranties or representations not herein contained. This Contract shall be construed under the laws of the Commonwealth of Virginia.

7. Life Estate. Life Estate for Terry Nester will be terminated at closing.

IN WITNESS WHEREOF, the Purchaser and the Seller have duly executed this Contract as of the day and year first above written.

| Sean Nester | | Date |
|----------------|-----------------------|------|
| | | |
| Terry Nester (| Life Estate) | Date |
| | | |
| | | |
| | | |
| Purchaser Nar | ne | |
| Address | | |
| Phone # | Email | |
| | | |
| | (Purchaser signature) | Date |
| | | |
| Purchaser Nar | ne | |
| Address | | |
| Phone # | Email | |
| | (Purchaser signature) | Date |
| | (Turonasor Signature) | Duie |
| | | |

Seller's Initials